Detroit River International Crossing Study

Draft Environmental Impact Statement (DEIS)/ Section 4(f) Evaluation



Public Hearing Advertised In:

- Detroit Free Press
- Detroit News
- Latino Press
- Arab American News
- Michigan Chronicle
- News-Herald/Downriver
- Michigan Citizen
- Ecorse Telegram

DEIS and Technical Reports Available at:

- MDOT Lansing Office
- MDOT Metro Region Office
- MDOT Detroit Transportation Service Center
- MDOT Taylor Transportation Service Center
- City Hall Central District, 2
- City Hall Northwestern District
- City Hall Northeastern District
- City Hall Western District
- City Hall Eastern District
- City Hall Southwestern District

- Allen Park Library
- Bowen Branch Public Library
- Campbell Branch Library
- Delray Recreation Center
- Detroit Public Library
- Ecorse Library
- Henry Ford Centennial Library
- Kemeny Recreation Center
- Melvindale Library
- River Rouge Library
- Southwestern High School Library
- Rep. Tobocman's District Office


Detroit River International Crossing Study

Draft Environmental Impact Statement (DEIS)/4(f) Evaluation

Also available online @ www.partnershipborderstudy.com

DEIS Availability Briefing

- Study Overview
- DEIS Documents
- Hearing and Comment Period
- MDOT Contact



Documents Available for Public Review & Comment

- DEIS
 - Executive Summary
- Technical Reports

Detroit River International Crossing Study

The Business of Borders

The Business of Borders

- The Detroit-Windsor border is the busiest trade corridor in the world.
- Over 40% of our nation's trade with Canada occurs at crossings in Detroit and Port Huron.
- The U.S. and Canada are each others' largest trading partners. Over \$1.1 Billion in goods cross between the two countries every day.
- U.S.- Canadian trade supports 7.1million U.S. jobs, 221,500 Michigan jobs, and 1 in 3 Canadian jobs.


Detroit River International Crossing Study

Keep Michigan Competitive !!

Existing Detroit River International Crossings



The Detroit Windsor Tunnel



The Ambassador Bridge



What is the "Detroit River International Crossing Study"?

DRIC (Detroit River International Crossing) is a study to determine the appropriate type and location of a possible new crossing, as well as connections to an interstate freeway in the U.S. and Highway 401 in Ontario, Canada.

U.S. HIGHNAY CONNECTION

U.S. INSPECTIO PLAZA

CANADIAN HIGHWAY CONNECTION

DRIC is a Bi-national Undertaking

The Border Transportation Partnership









Cooperating Federal Agencies—U.S.

- Federal Highway Administration
- U.S. Environmental Protection Agency
- U.S. General Services Administration
- U.S. Department of Homeland Security
- U.S. Army Corps of Engineers
- U.S. Fish & Wildlife Service
- U.S. Coast Guard
- U.S. Department of State

















What is the "Detroit International Bridge Company Enhancement Proposal"

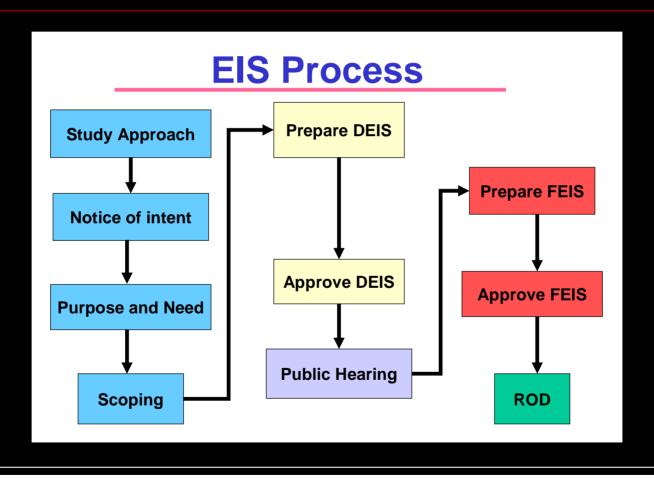
- Ambassador Bridge Company seeking environmental clearance for a replacement bridge (U.S. and Canada).
 - Private construction and operation
 - Private ownership and control
 - Funded largely or totally through tolls



What is the "Gateway Project"?

The Gateway Project will build new connections from the Ambassador Bridge plaza to I-75.

Where we are at in the EIS Process...



This presentation is about

The Detroit River International Crossing Study Draft Environmental Impact Statement



General Categories of Impacts

- Environmental
- Social
- Economic

Purpose of DRIC Project

- To provide safe, efficient and secure movements of people and goods across the U.S.-Canadian border in order to support the economies of Michigan, Ontario, Canada and the U.S. and,
- To support the mobility needs of national and civil defense to protect the homeland.

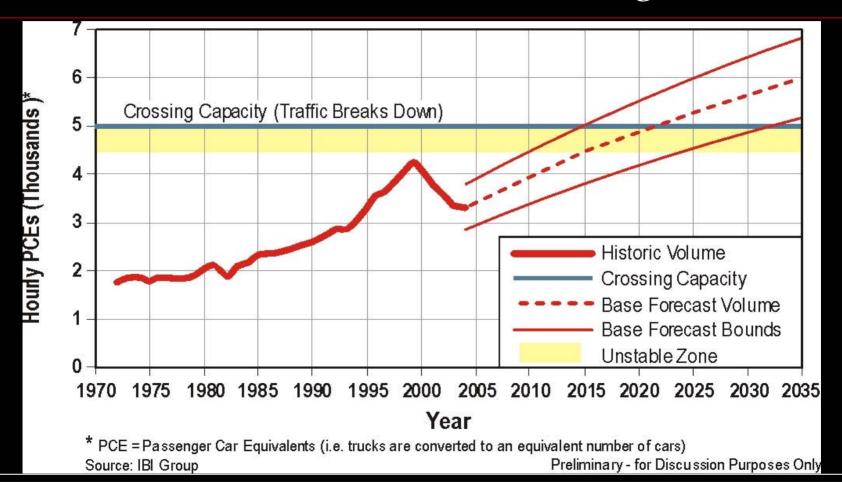
Need for Project

- Capacity
- System connectivity
- Processing capability
- Reasonable and secure crossing options

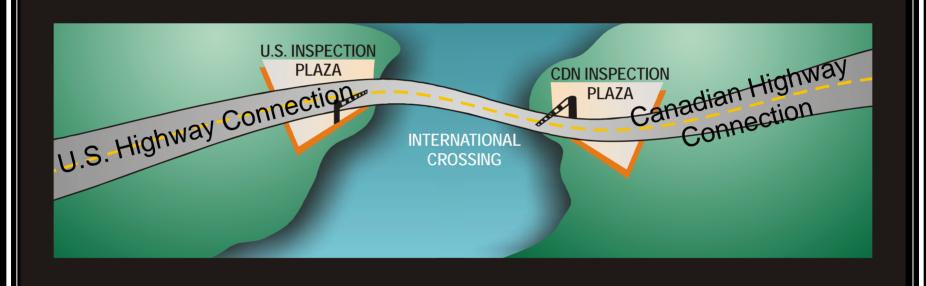
Forecasts Indicate by the year 2035 that...

- Car traffic is expected to increase by 57%
- Truck traffic is expected to increase by 128%
 - ✓ We'll outgrow the connecting roads and the border plazas first

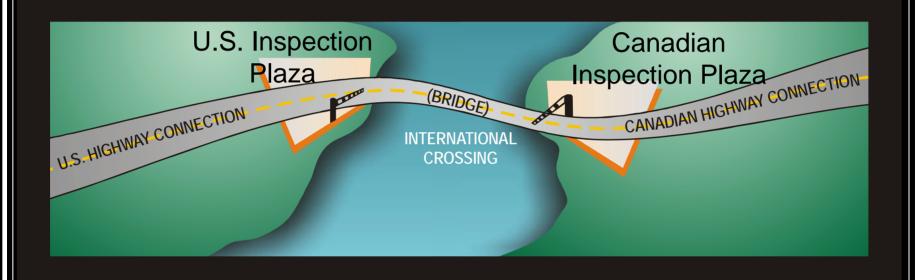
Travel Demand vs. Capacity: Combined Detroit River Crossings



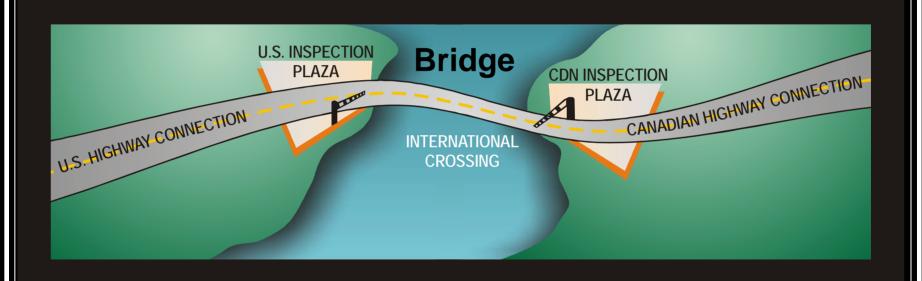
Critical Area: Access Roads



Critical Area: Plazas



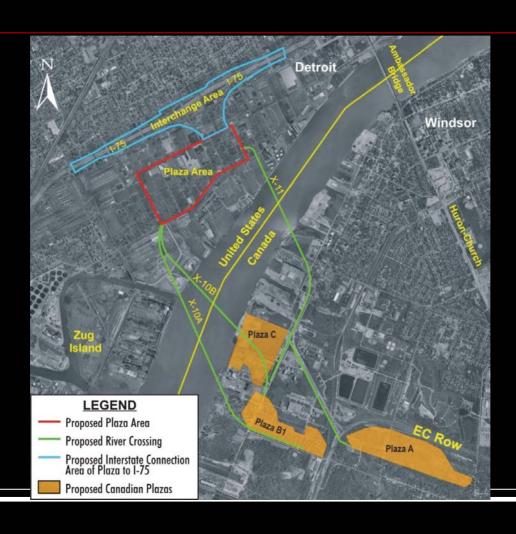
Critical Area: Bridge



Existing Detroit River International Crossings



Area of Analysis for Crossing System









Practical Alternatives

- Nine Build Alternatives
- One No-Build Alternative

Bridge Types Studied: Suspension



Bridge Types Studied: Cable Stay





Examples of Impacts


Who would have to move?

No one would have to move if nothing is done. But, the Delray community would continue to lose housing.

Delray Area



Delray Area



Expected Relocations with DRIC

Between 324 and 414 Dwellings, including 2 apartment buildings with a total of 100 dwelling units

Between 41 and 56 businesses

Who would be impacted the most?

- About 32% of the households in the Delray Study Area are classified as low income in the 2000 U.S. Census.
- This compares to 10% for the whole region and 24% for the City of Detroit.
- These include people who are White, African American, and Hispanic/Latino.

What about jobs and taxes?



Forecast of Permanent Jobs with DRIC

- Would attract about 25,000 jobs statewide in one year alone because additional border capacity will support basic industries which depend on it to sell their products
- Would add 3,350 new jobs in Southeast Michigan just due to enhanced accessibility provided by another crossing

Forecast of Construction Jobs with DRIC

- Create up to 10,400 construction jobs
- Add up to 27,000 indirect jobs

What about traffic?

- If nothing is done, traffic in the local area will grow slowly on major roads, like I-75.
- Traffic in the Mexicantown area should improve with the Gateway Project.
- With a new bridge, traffic will be handled better than with only the existing crossings.

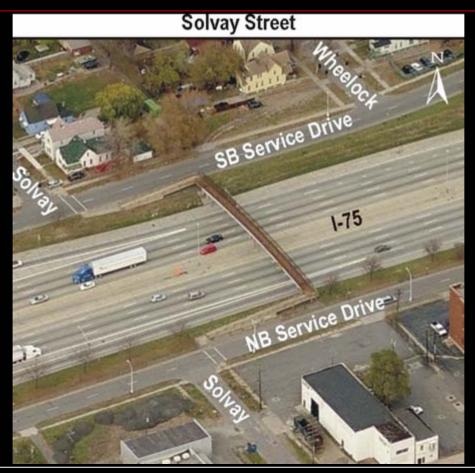
Possible Interchange Modifications



Possible Street Closures



Possible Pedestrian/Bicycle Crossing Closures



What about air quality?

Air quality will improve.

Will noise get better or worse?

- Noise levels should go down
- Some noise walls will be built



What about impacts on parks?

Impacts on Parks

- Rademacher Recreation Center (now closed) would be eliminated
- Rademacher Park plus one play lot would


be eliminated



What about impacts on Places of Worship?

Impacts to Places of Worship

St. Paul AME Church



Will there be visual or lighting impacts?



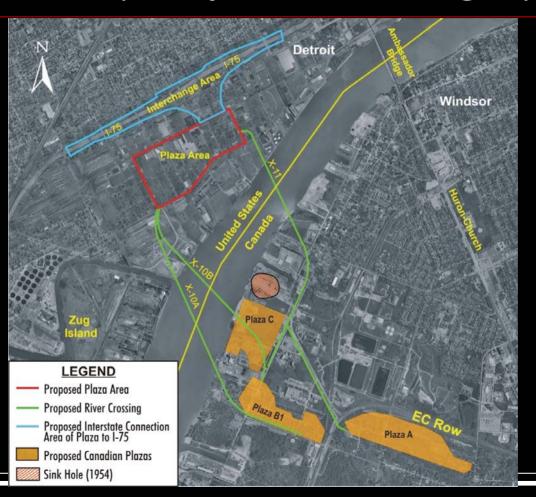


Fort Wayne



What about Geotechnical (Drilling) Results?

Area of Analysis for Crossing System



Summary of Impacts with No Build Alternative

- No one would have to move if nothing is done. But, the Delray community would likely continue to lose housing.
- Further loss of jobs statewide and regionally can be expected
- More abandoned industrial sites are likely
- Less traffic congestion and noise and better air quality are expected in Mexicantown when the Ambassador Gateway Project connects the Ambassador Bridge with I-75 in 2009

Summary of Impacts with DRIC


No Impacts on:

- Wetlands
- Water Quality
- Threatened and Endangered Species

Summary of Impacts with DRIC

- New jobs
- Local traffic patterns changed
- Improved air quality
- Proposed noise walls
- Potential revitalization

Possible Community Enhancements



What is the DRIC's U.S. Cost?

- The U.S. part of this cost is between \$1.28 billion to \$1.49billion (with inflation) which includes:
 - Property Acquisition
 - ✓ Interchange with I-75
 - ✓ Plaza
 - Half of bridge

Public Hearings

- 5:00 to 8:30 p.m.
 - ✓ Formal Presentation at 6:30 p.m.



- March 18 at Southwestern High School
 - √ 6921 W. Fort St., Detroit
- March 19 at LA SED Gymnasium
 - √ 7150 W. Vernor, Detroit

Comment Period

Now through April 29, 2008

Your
input
is vital!

The Detroit River International Border Crossing Comment Form

The Michigan Department of Transportation (MDOT) is sponsoring this Detroit River International Corridor Study in southeastern Michigan. The Environmental Study Phase of the project involves stakeholders and the public through several rounds of meetings over the period ending in 2007. The purpose of the Detroit River International Corridor Study is 1) to provide safe, efficient and secure movement of people and goods across the Canadian/US border on the Detroit River area to support the economics of Michigan, Ontario, Canada, and the US; and 2) to support the mobility needs of natural and civil defense.

GET INVOLVEDI

A series of meetings will be held during this study. If you would like to receive notice of future meetings, and have not already received a mailing, please give us your name and address.

Name	
Address	
City / ZIP	
Email	
How did you learn of this meeting? (Check One)	 Other
TELL US WHAT YOU THINK.	Specif
We want to know what you think the issues are that	
1-800-900-2649.	
1-800-900-2649.	
1-800-900-2649.	
1-800-900-2649.	
1-800-900-2649.	
1-800-900-2649.	
1-800-900-2649.	
address? Anything you have to say is important. U 1-800-900-2649. Leave a message or add your name to the mailing li	

Contacts

Comments to:

Robert H. Parsons
Public Involvement and Hearings Officer
517.373.9534

Parsonsb@michigan.gov

Senior Project ManagerMohammed S. Alghurabi517.373.7674

alghurabim@michigan.gov

Thank you!



Questions/Comments?

